

In partnership with



Date:24/04/2024

# Roadworks Bulletin – District of Newark and Sherwood Temporary Prohibitions – Patching Repairs, Southwell & North Muskham

Locations	<u>Mill Lane, North Muskham –</u> for its full length of road.
	<u>Cooks Lane, Southwell –</u> for its full length of road.
	<u>Saversick Lane, Southwell –</u> for its full length of road.
	<u>Leachcroft Hill, Southwell –</u> for its full length of road.
	<u>Westhorpe, Southwell –</u> from its junction with Leachcroft Hill to its junction with Oxton Road.
Date & Time	Mill Lane –
	from 08:00 hours on Wednesday 22 <sup>nd</sup> May until 15:30 hours on Friday 23 <sup>rd</sup> May 2024
	<u>Cooks Lane –</u>
	from 08:00 hours on Thursday 6 <sup>th</sup> June until 15:30 hours on Wednesday 12 <sup>th</sup> June 2024
	<u>Saversick Lane –</u>
	from 08:00 hours on Thursday 13 <sup>th</sup> June until 15:30 hours on Tuesday 18 <sup>th</sup> June 2024
	<u>Leachcroft Hill –</u>
	from 08:00 hours on Wednesday 19 <sup>th</sup> June until 15:30 hours on Wednesday 26 <sup>th</sup> June 2024
	<u>Westhorpe –</u>
	from 08:00 hours on Thursday 27 <sup>th</sup> June 2024 until 15:30 hours on Wednesday 3 <sup>rd</sup> July 2024

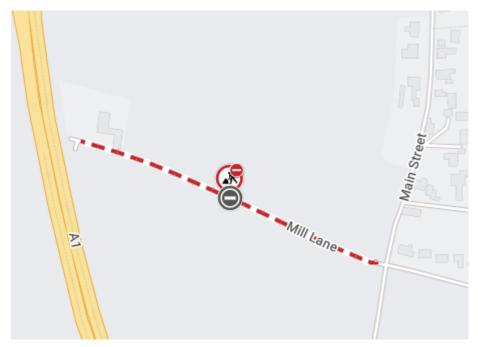
Via East Midlands on behalf of Nottinghamshire County Council
Temporary Road Closure and Parking Restriction
Large Scale Patching Repairs
Cooks Lane – Halam Road – Saversick Lane – Oxton Road and vice versa. Saversick Lane – Halam Road – Cooks Lane – Oxton Road and vice versa. Leachcroft Lane – Oxton Road – Westhorpe and vice versa. Westhorpe – Leachcroft Hill – Oxton Road and vice versa.
Gillian Smith- 0115 6669926
Steve Wilson- 07929841903

Roadworks information at <u>www.nottinghamshire.gov.uk/roadworks</u> Parking Restrictions at <u>http://www.nottinghamtraffweb.co.uk/</u>

#### Red= Road Closure

**Blue= Diversion Route** 

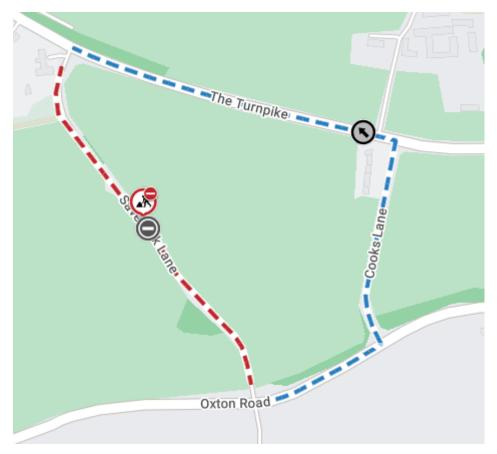
# Mill Lane -



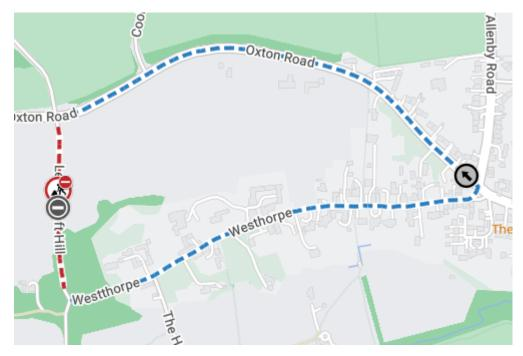
Cooks Lane -



## Saversick Lane -



## Leachcroft Hill -



Westhorpe -

